Nurture, Grow, Treasure



PROJECT TITLE:

PROPOSED CONSTRUCTION OF 2X500kV TRANSMISSION LINES FROM NZHELELE SUBSTATION TOCONNECT WITH POWER LINES FROM TRIANGLE SUBSTATION (ZIMBABWE) IN MUSINA, WITHIN THE VHEMBE DISTRICT MUNICIPALITY, LIMPOPOPROVINCE

SPECIALIST REPORT:

Heritage Impact Assessment Study for the Proposed Nzhelele-Triangle 2x 500kv Power Line from Nzhelele to Zimbabwe, Limpopo Province, South Africa

VERSION: FINAL HIA

DATE: 25 APRIL 2016

NGT Consulting (Pty) Ltd

Registration: 2012/166782/07 V.A.T: 4410265724

No. 2 Windsor Place, Princesses Avenue, Windsor West, Randburg, 2194

Tel: 011 476 6057 Fax: 011 476 7563

Error! Hyperlink reference not valid. / nkosinathi@ngtconsulting.co.za



ACKNOWLEDGEMENT OF RECEIPT

CLIENT:	BAAGI ENVIRONMENTAL CONSULTANCY CC
Contact Person	Mr Tinashe Maramba
Telephone Number	012 993 0756 / 7
Fax Number	012 993 0743
Cell phone Number	072 309 0502
E-mail Address:	tinashe@baagi.co.za

CONSULTANT:	NGT CONSULTING (PTY) LTD
Corporate Affairs	Nkosinathi Tomose
Author(S):	Mr Nkosinathi Tomose – Principal Heritage Consultant
Telephone Number	011 476 6057
Fax Number	011 476 7563
Cell phone Number	078 163 0657
E-mail Address:	nkosinathi@ngtconsulting.co.za

CONTACT PERSON:	NKOSINATHI TOMOSE	
SIGNATURE:		



COPYRIGHT

This Heritage Impact Assessment (HIA) report (including all the associated data, project results and recommendations) whether manually or electronically produced, forming part of the submission and any other subsequent reports or project documents such as the inclusion in the Environmental Impact Assessment report (EIA) document for which it is intended for - totally vest with the author Nkosinathi Tomose and the company he represent - NGT Consulting (Pty) Ltd (here with referred to as NGT Consulting). Therefore, it is the author's views that no parts of this report may be reproduced or transmitted in any form whatsoever for any person or entity without prior written consent and signature of the author. This limitation is with exception to Baagi Environmental Consultancy CC, Lead Environmental Consultant for Eskom whose limitation to use the report and its results and recommendations shall be lifted with and after full settlement of the fees agreed upon with NGT Consulting for the compilation and production of the report.

The limitation for the transmission of the report, both manually and electronically without changing or altering the reports results and recommendations, shall also be lifted for the purposes of submission, circulation and adjudication purposes by the relevant heritage authorities such as Limpopo Provincial Heritage Resources Agency - LIHRA (provincial heritage authority) and SAHRA and/or any other interested legalised government authority such as the Department of Environmental Affairs (DEA).

NGT consulting takes full liability for its specialists working on the project for all the heritage related matters.

NGT Consulting will not take any liability for any other environmental related issues or challenges for the project other those services appointed for - these are the liability of the client.

DECLARATION OF INDEPENDENCE

This report has been compiled by Nkosinathi Tomose for NGT Consulting on behalf of Baagi Environmental Consultancy CC and Eskom Holdings SOC Ltd. The views expressed in this report are entirely those of the author and no other interest was displayed during the decision making process for the project.

CONSULTANT:	NGT CONSULTING
Contact Person	Nkosinathi Tomose
Signature	WI Ames

EXECUTIVE SUMMARY

NGT Consulting (Pty) Ltd was appointed by Baagi Environmental Consultancy CC to conduct a Heritage Impact Assessment (HIA) (exclusive of Palaeontological desktop study) for the proposed construction of 2X500kV Transmission Lines from Nzhelele Substation to Connect with Power Lines from Triangle Substation (Zimbabwe) in Musina, within the Vhembe District Municipality, Limpopo Province. The HIA forms part of specialists' inputs impact assessment studies required to fulfill the EIA process. The project name is known as Nzhelele-Triangle Transmission Line. The EIA is done in terms of the National Environmental Management Act Section 24 of the NEMA, No 107 of 1998 and the 2010 EIA Regulations (Government Notice 544 published in terms of the NEMA, No 107 of 1998). The HIA is conducted in terms of Section 38 (1) of the National Heritage Resources Act, No. 25 of 1999. The standard NGT Consulting HIA entailed conducting a detailed background information search of the affected environment. A physical survey of the project foot print to identify, record/document and map out any archaeological and heritage resources along and within the development footprint. The assessment and evaluation of impacts on the identified heritage resources follows this process.

The following conclusions and recommendations are made about the Eskom power line in terms of heritage resources management.

Conclusions:

- It is concluded that the heritage scoping of the affected environment yielded the archaeological, history and heritage of the affected environment and we know from this that the development footprint is located within a rich cultural landscape.
- The proposed development has a potential to contribute to the discovery of new archaeological
 and heritage sites in the region, but also the potential to contribute to the destruction of
 archaeological resources.
- Based on the various analyses of the project area and the proposed powerline corridors it is concluded that Alternative 2B be omitted from the list of preferred alternatives. Alternative 1 is has a potential to impact on more archaeological resources because it is closer to the Mapungubwe cultural landscape especially in the northern section. However, there is an existence of powerlines in the in this corridor. If the new line will be set/established east of existing powerline this alternative can be considered as least preferred Alternative to Alternative 2 and Alternative 2A and Alternative 1/2.
- Alternative 2, Alternative 2A and Alternative 1/ 2 the most preferred alternatives for the proposed powerlines these are the alternatives that should be granted a Positive Review Comment.

However, should these two alternatives not be considered by the developer; Alternatives 1 should be considered.

Recommendations:

- It is recommended that SAHRA approves Alternative 2, Alternative 2A and Alternative 1/2 the most
 preferred alternatives for the proposed powerlines and grant this alternative a Positive Review
 Comment
- Should these alternatives not work out Alternative 1 and Alternative 1B not be supported by the developer, SAHRA should consider Alternative 1 with the powerline developed east of the existing powerlines found along the alternative in the northern section.
- It is recommended to the client that once the EIA process has been completed, a specialist walkdown programme should be developed for the approved Alternative (i.e. preferable Alternative 2, Alternative 2A and Alternative 1/2) as part of the Construction Environmental Management Programme.
- A heritage consultant or archaeologist should be employed in the specialist walkdown to conduct a
 site specific HIA for the preferred alternative and assess the location of tower positions in relation to
 any other heritage resources that would be identified in the walkdown as part of Construction
 Environmental Management Programme.
- The heritage specialist would then advise both SAHRA and the developer on the mitigation measures for sites that would be impacted and applied for heritage permits for their mitigation in line with the NHRA, No. 25 of 1999.
- Furthermore, a palaeontological study should be conducted as part of the site specific HIA since areas of the affected environment show sign of rocks with high and medium sensitivity levels in terms of palaeontological resources (*Figure 18*). This HIA did not cover the scope of the Palaeontological Impact Assessment (PIA)

TABLE OF CONTENTS

COPYRI	GHT		0
DECLAR	ATIO	N OF INDEPENDENCE	1
EXECUT	IVE S	JMMARY	2
Conc	lusion	S:	2
Reco	mmer	ndations	3
ABBREV	/IATIC	NS:	8
1. IN	TROD	JCTION	11
1.1.	Pro	ject background	11
1.1	1.1.	Summary of the Proposed Project	11
1.1	1.2.	Proposed Project Aims	11
1.1	1.3.	Terms of Reference for the Appointment of Archaeologist and Heritage Specialist	12
2. BA	CKGR	OUND OF THE STUDY AREA	14
2.1.	Arc	haeological Background	14
2.2.	Sto	ne Age Archaeology	14
2.2	2.2.	Middle Stone Age ~300kya — 35kya	15
2.2	2.3.	Later Stone Age 35kya-2kya	16
2.3.	Iroi	n Age Archaeology	17
2.4.	Roc	k Art	19
2.5.	His	corical Background of Nzhelele	21
2.6 H	istory	of the Venda People	21
2.6.	Des	cription of the affected environment	23
2.7.	Des	cription of proposed activities: Proposed Infrastructure	30
2.8.	Ne	eds and Desirability	30
2 847		201007	20

3.1. Legislative Requirements	30
3.2. Methodology	30
3.2.1 Step I: Literature Review (Desktop Phase)	31
3.2.2. Step II: Physical Survey	31
3.2.3. Step III: Data Consolidation and Report Writing	32
3.2.4. Assessment of Site Significance in Terms of Heritage Resources Management Methodologies	33
3.2.5. Impact Assessment Criteria in Accordance to Plomp 2004	34
4. ASSUMPTIONS: LIMITATIONS, EXCLUSIONS AND UNCERTAINITIES	37
4.1. Limitations:	37
4.3. Uncertainties	38
5. FINDINGS	39
5.1. Research on SAHRA HIA's conducted in and around the proposed development area:	39
5.2. Field Findings	40
6. DISCUSSION OF THE RESULTS	47
7. CONCLUSIONS	51
8. RECOMMENDATIONS	51
9. REFERENCES	53
LIST OF FIGURES	
Figure 1: Map of the affected environment and proposed corridors @Baagi 2016	13
Figure 2- Location of the proposed powerline servitudes in relation to national and local roads, Beitbridge a	
Musina	
Figure 3- The natural environment in and around the proposed development area	25
Figure 4- Mining areas near Musina	26
Figure 5- Town lands in and around Musina	27
Figure 6- Farms nears Musina	27

Figure 7- Roads in and around the development area	. 28
Figure 8- Sand River pictures	. 29
Figure 9- Railway bridge at Sand River	. 29
Figure 10- Map of SAHRA database consulted for projects conducted in and around the study area @ SAHRA	١,
2016. Yellow trapezoid our area of concern	. 40
Figure 11- Meremani Nature Reserve archaeological dig	. 41
Figure 12- Arial view of the sites within Meremani Nature Reserve	. 42
Figure 13-Musina Cemetery	. 44
Figure 14-Artonville Mining Village	. 46
Figure 15: Artonvilla mining community. Note the amphitheatre in red circle and old compound design in yellow circle	. 46
Figure 16- Distribution of Khami (Late Iron Age) sites along the Limpopo River. Note to Khami Capital near of project area (red arrow). @ Huffman, 2007	
Figure 17- Distribution of known archaeological sites west of the project footprint. @ Huffman, 2007	. 49
Figure 18- The extent of Mapungubwe culture in the diagonal box. @ Huffman, 2007	. 50
Figure 19- Distribution of the three identified heritage site complexes within Alternative 2A and Alternative 2	
Figure 20 -SAHRA Palaeontological Sensitivity Map show areas of high to medium sensitivity for palaeontological resources @ SAHRA, 2016	
LIST OF TABLES	
Table 1: Description of the affected environment of the proposed EskomPower line	. 23
Table 2: List of Proposed Activities	. 30
Table 3: List of activities in-line with the project scope	. 30
Table 4: Site significance classification for archaeological standards for palaeontological and meteorite sites standards as prescribed by SAHRA. Adopted to all heritage sites within the affected environment for the proposed powerline	
Table 5- Probability of Impacts (This describes the likelihood of the impact actually occurring)	. 35

Table 6- Duration of Impact Occurring (The lifetime of the impact)	. 35
Table 7- Scale of Impact (The physical and spatial size of the impact)	. 35
Table 8- Magnitude/ Severity of Impacts (Does the impact destroys the environment, or alters its function)	. 35
Table 9- Significance of Impact (This is an indication of the importance of the impact in terms of both physical extent and time scale, and therefore indicates the level of mitigation required)	
Table 10 -The following weights were assigned to each attribute	. 36
Table 11- Heritage Impact Assessment	. 37
Table 12- Site ZZ-01 Description and Field Grading	. 40
Table 13- Impact assessment rating to site ZZ-01 in accordance to Plomp 2004 impact assessment ratings (Refer to Section 3.2.5)	. 40
Table 14- Site ZZ-02 Description and Field Grading	. 42
Table 15-Impact assessment rating to site ZZ-02 in accordance to Plomp 2004 impact assessment ratings (Ref	
Table 16- Site ZZ-03 Description and Field Grading	. 44
Table 17-Impact assessment rating to site ZZ-03 in accordance to Plomp 2004 impact assessment ratings (Ref	

ABBREVIATIONS:

Acronyms	Description
AIA	Archaeological Impact Assessment
ASAPA	Association of South African Professional Archaeologists
ARCH	Archaeological
BAR	Basic Assessment Report
BID	Background Information Document
BEL	Built Environment and Landscape
BGG	Burial Grounds and Graves
BGG	Proven not to be Burial Ground and Grave
CRM	Cultural Resource Management
DEA	Department of Environmental Affairs
EAP	Environmental Assessment Practitioner
EIR	Environmental Impact Report
EIA	Environmental Impact Assessment
ESA	Early Stone Age
GIS	Geographic Information System
GPS	Global Positioning System
HIA	Heritage Impact Assessment
I&AP	Interested and Affected Party
K.y.a	Thousand years ago
LSA	Late Stone Age
LIA	Late Iron Age
MSA	Middle Stone Age
MIA	Middle Iron Age
NHRA	National Heritage Resources Act
NEMA	National Environmental Management Act
NWA	National Water Act
PHRA	Provincial Heritage Resources Authority
LPHRA	Limpopo Provincial Heritage Resources Authority
PSSA	Palaeontological Society of South Africa
ROD	Record of Decision
PDAFP	Proposed Development Area Footprint
SAHRA	South African Heritage Resources Agency

TERMS AND DEFINITIONS

Archaeological resources

This includes:

- Material remains resulting from human activities which are in a state of disuse and are in or on land and which are older than 100 years including artefacts, human and hominid remains and artificial features and structures;
- rock art, being any form of painting, engraving or other graphic representation on a fixed rock surface or loose rock or stone, which was executed by human agency and which is older than 100 years, including any area within 10m of such representation;
- wrecks, being any vessel or aircraft, or any part thereof which was wrecked in South Africa, whether
 on land, in the internal waters, the territorial waters or in the maritime culture zone of the
 republic as defined in the Maritimes Zones Act, and any cargo, debris or artefacts found or
 associated therewith, which is older than 60 years or which SAHRA considers to be worthy of
 conservation;
- Features, structures and artefacts associated with military history which are older than 75 years and the site on which they are found.

Cultural significance

This means aesthetic, architectural, historical, scientific, social, spiritual, linguistic or technological value or significance.

Development

This means any physical intervention, excavation, or action, other than those caused by natural forces, which may in the opinion of the heritage authority in any way result in the change to the nature, appearance or physical nature of a place or influence its stability and future well-being, including:

- Construction, alteration, demolition, removal or change in use of a place or a structure at a place;
- Carrying out any works on or over or under a place;
- Subdivision or consolidation of land comprising a place, including the structures or airspace of a place;
- Constructing or putting up for display signs or boards;

- Any change to the natural or existing condition or topography of land; and
- Any removal or destruction of trees, or removal of vegetation or topsoil

Heritage resources

This means any place or object of cultural significance

1. INTRODUCTION

1.1. Project background

1.1.1. Summary of the Proposed Project

Eskom is proposing a construction 2x500kv Transmission Lines from Nzhelele Substation to connect with Power Lines from Triangle Substation (Zimbabwe)in Musina, within the Vhembe District Municipality, Limpopo Province. The powerline will traverse the area between the Soutpansberg Mountains in Limpopo and the Zimbabwe border currently fed from Tabor and Spencer. The alternatives are proposed as follows:

- Alternative 1 (Alt 1) starts from the N1 and R525 Junction in the south -travelling northwards. It bends west above the Sand River, passing the town of Musina and Musina Nancefiled in the east. From just below the R572, it bends north passing a section of the N1 until it reaches Beitbridge at the border of Zimbabwe and South Africa (Figure 1).
- A combination of Alternative 1 and Alternative 2 (herewith referred to as Alt 1/2) circles around the N1 and R525 Junction in the south (Figure 1).
- From the N1 and R525 Junction circle in the south, the line extends east towards the R508 (north of Chipise) as **Alternative 2** (**Alt 2**) (Indigo colour line).
- Around the R508 the line forms a junction with one line (**Alternative 2B/Alt 2B**) extending east passing the nature reserve towards the Limpopo River (yellow line) (*Figure 1*).
- At the junction created by the powerlines around the R508, one line bends north and westwards and north again passing Musina in the east towards the Limpopo River (Orange Line). This line forms Alternative 2A herewith referred to as **Alt 2A** (*Figure 1*).

1.1.2. Proposed Project Aims

Eskom's mandate is to provide electricity in an efficient and sustainable manner. Eskom is a critical and strategic contributor to the government's performance in providing the country's citizens with a secure supply of electricity. In pursuing its mandate, Eskom's purpose is to provide sustainable electricity solutions to grow the economy and improve the quality of life of the people in South Africa and the region.

The Nzhelele Integration project proposes the establishment of 2x500kv Transmission Lines from Nzhelele Substation to connect with Power Lines from Triangle Substation in Zimbabwe border currently fed from Tabor and Spencer. It will be fed via two 500 kV lines from Tabor and Borutho, respectively.

1.1.3. Terms of Reference for the Appointment of Archaeologist and Heritage Specialist

The nature and size of the construction requires an environmental authorisation. As a result, the environmental application process developed in terms of the Section 24 of the National Environmental Act (NEMA), No. 107 of 1998 as amended (2014) with the 2010 EIA (EIA) Regulations requires a HIA study to be undertaken as part of the environmental management process. There are also other various triggers to this project because of the nature of proposed activities. The following legislation also becomes relevant – National Water Act (NWA), 1998 (Act No. 36 of 1998) and National Heritage Resources Act (NHRA), No.25 of 1999.

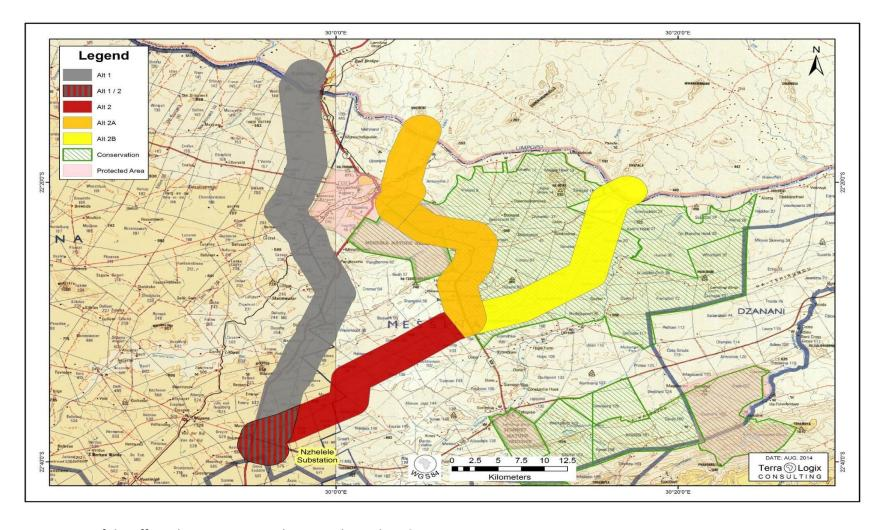


Figure 1: Map of the affected environment and proposed corridors @ Baagi 2016

2. BACKGROUND OF THE STUDY AREA

2.1. Archaeological Background

The study area is situated within the Limpopo Province from Nzhelele to the border of South Africa and Zimbabwe within and around the Musina area. Limpopo is one of the provinces with an abundance of known and documented archaeological sites. Heritage resources found date from the Earlier Stone Age until late Iron Age as well as contact and historical archaeology.

2.2. Stone Age Archaeology

2.2.1. Earlier Stone Age 2.5mya – 300kya

The Earlier Stone Age (ESA) dates to ~2.5 mya with stone artefacts found at Gona in Ethiopia. This early stone tool technology is called Oldowan after the first tools recovered were described by Mary Leakey at Olduvai Gorge, Tanzania. The Oldowan is characterized by a simple core and flake industry and is also referred to as Mode 1 technology. The tool makers, believed to be *Homo habilis*, used river cobbles and pebbles to produce flakes for various cutting and scraping activities. The knapping process resulted in sharp edges on the cores, which were also used as tools by the tool makers. Oldowan sites are most often associated with perennial river settings suggesting early hominins were closely tied to these sources of raw material. However, due to the limited number of Oldowan sites it is likely this is archaeological bias and is a reflection of preservation and eventual recovery by researchers.

In South Africa the earliest Oldowan stone tools date to ~2.0 mya and are found at four sites; Swartkrans (Sutton 2012), Sterkfontein (Kuman and Field 2009) and Kromdraai (Kuman and Field 1997) in the Cradle of Humankind in Gauteng Province and at Wonderwerk Cave (Chazen 2008) in the Northern Cape.

After almost a million years of a somewhat stasis use of technology, innovations appear in the archaeological record around 1.7 mya. This new, more adaptive technology is called the Acheulean. The Acheulean is characterized by large cutting tools (LCT) such as handaxes, picks and cleavers. These heavy -duty tools are often made on large flake blanks reflecting a greater use of raw material sources than what was seen in the Oldowan. The makers of LCTs show adaptability in technology and behaviour as sites are greater in size and have a higher density of tools present (Kuman 2014). In addition, Acheulean sites are found in a variety of environmental habitats suggesting greater use of the landscape.

West of the study area in the Limpopo River valley along the borders of South Africa, Zimbabwe and Botswana Earlier Stone Age material has been recovered from three sites: Hackthorne, Kudu Koppie and Keratic Koppie. All three sites yielded ESA Acheulean material. These sites exist along a paleo-escarpment south of the current position of the Limpopo River. Additionally, surveys in the area identified occasional LCTs scattered on the landscape suggesting ESA tool makers were widely occupying the area.

2.2.2. Middle Stone Age ~300kya – 35kya

The Middle Stone Age follows the Earlier Stone Age, appearing around 300k years ago and continuing until ~40/30k years ago (McBrearty and Brooks 2000). The MSA is characterised by a change in stone tool types. Handaxes and cleavers, which had been part of the Earlier Stone Age tool kit for well over a million years, are replaced with lighter, more standardised flake and blade industries, largely driven by the devel opment of hafting technology (Lombard 2006, Wadley 2005). An important part of the flake industry is the production of points. Additionally, prepared core reduction techniques become common in the MSA.

In addition to technological changes occurring in the MSA, the period is also important for two other significant archaeological attributes. The MSA represents the first appearance of anatomically modern Homo sapiens and, arguably, the first appearance of modern human behaviour.

In the last two and a half decades, the Middle Stone Age has become a critical time period in the debates surrounding modern *Homo sapiens*. Much of this renewed interest in the MSA has, more recently, been focused on the South African archaeological record. Several South African sites, primarily those on the southern cape coast, have yielded remarkably preserved archaeological material from 50k -100k years ago. While sites in the interior of the country have not exhibited the same preservation from this time period, there exists a limited record of stone artefacts.

West of the study area MSA artefacts were recovered from the Limpopo River valley area at the Kudu Koppie and Keratic Koppie sites. Additionally, MSA artefacts were identified during surveys on the Parma Farms south of the Palaeo Limpopo River escarpment. The surveys also resulted in the identification of several large scatters of artefacts at raw material outcrops reflecting MSA stone tool factory sites (Sutton 2007).

2.2.3. Later Stone Age 35kya-2kya

The LSA is characterized by the presence of microlithic (small stone tool) technologies, including bladelet (small blade) production. In addition to the downsizing to small flakes and blades, the LSA reflects more widespread use of symbols and art, the presence of bored stones and digging sticks, tortoise shell bowls, ostrich egg shell beads and greater use of bone points.

The earliest firmly dated South African LSA site is Border Cave along the border of South Africa and Swaziland. The LSA at Border Cave dates to 38kya and reflects the transition from MSA technology to LSA technology with the presence of some MSA tool types alongside microlithic stone tools.

In South Africa the LSA can be loosely divided into three periods, represented by technologic all change that is most likely hunter-gatherer adaptations to shifting climate conditions.

- Late Pleistocene 40-12kya. The <u>Robberg</u> is a microlithic industry that reflects a high reliance on small blades (bladelets), especially after 20kya.
- Terminal Pleistocene / Early Holocene 12-8kya. The <u>Oakhurst</u> reflects a move back to broader and larger flakes and scraping tools. The raw material includes more coarse-grained rocks.
- Holocene 8kya-contact period. The <u>Wilton</u> represents a move back towards microlithic assemblages
 with many thumbnail size scrapers. This period also reflects the use of a large variety of bone and
 shell tools.

The later part of the LSA shows a marked increase in burials, in some cases including other (for ornamentation) and grave goods and, more common, painted gravestones. There is also an increase in rock paintings and engravings (Wadley 1993).

LSA sites have been recorded west of the study area in the greater Mapungubwe landscape. Five sites have been excavated—Balerno Main Shelter, Tshisiku Shelter, Balerno Shelter 2 and 3 (van Doornum 2000, 2005, 2007, 2008), and Little Muck Shelter (Hall and Smith 2000). These excavations show Later Stone Age people occupying the area from about 13kya. LSA material has also been recovered south of the study area on the Makgabeng Plateau in Limpopo Province. From the site of Leholamogo (28°49'32"E: 23°16'04"S) Stone Age artefacts recovered suggests hunter-gatherers continued their way of life in the area into the 19th century (Bradfield et al. 2009).

2.3. Iron Age Archaeology

According to Huffman (2007) the Iron Age marks the early evidence of farming communities in southern Africa. Animal husbandry, crop farming, pottery and metal working were introduced which in due time liberated hunter gatherers to change their predominately mobile way of life (Carruthers 1990). Due to vast technological discrepancies and settlement patterns within this period, researchers divided the Iron Age into three periods. The Early Iron Age (EIA) dates to AD 200 – 900, Middle Iron Age (MIA) dates to AD 900 – 1300, and the Late Iron Age (LIA) dates to AD 1300 – 1840 (Huffman 2007).

expected from the area: Iron Age sites from the Kalundu tradition. This type of tradition originates from northwest Africa and is known as the Western Stream (Huffman 2007) (see figure 1). Three types of potteries can be expected; Malapati, Eiland and Mutamba. Malapati is an Early Iron Age site dating to AD 700 – AD 1000. It is characterized by decoration and punctuates on the lip, multiple neck bands and large bands on shoulders (see figure 2). Mutamba is a Middle Iron Age site dating to AD 1000 – AD 1250. It is characterized by cross-hatched triangles with graphite and pendent triangle below lip (see figure 3). Lastly, Eiland is also a Middle Iron Age site dating to AD 1020 – AD 1300. It is characterized by herringbone type of design (see figure 4).

During an interview with Prof Huffman on 30 July 2014, for this study he stated that the following can be

The Shashe-Limpopo landscape, west of the study area, has undergone decades of research which has resulted in hundreds of Iron Age sites being identified.

One of the early important sites in the area was K2. In the K2 period (AD 1000 to AD 1220) there is evidence of wide international trade; imported glass beads, along with ceramics, are the earliest and most abundant artefacts in the archaeological record that attest to international trade. The K2 series is characterised by large quantities of transparent to translucent, turquoise to blue-green cylinders that generally have heat treated ends. (Wood, 2000) There are also beads found from Indo-Pacific origin which are generally red, yellow and green in colour.

Mapungubwe is a place of importance within the late Iron Age. Mapungubwe became a capital in about AD 1220, (Huffman, 2001) and represents the emergence of a new form of cultural division. A few elite people lived on top of the hill and the commoners would live at the bottom. This spatial pattern is associated with class distinction, and represents the origin of the Zimbabwe culture. This also correlates well with historical

examples of capitals at the top of the five-level hierarchy of leadership 1) family heads 2) headmen 3) petty chiefs 4) senior chiefs and 5) the king with most people settling below the hill and in front of it, on the west side.

By 1250, when Mapungubwe was at its peak of power, some 5 000 people lived in the area. This makes Mapungubwe Southern Africa's largest known settlement in its day. The people at Mapunguwe pioneered the famous walling later used at Great Zimbabwe. Three walling functions helped to facilitate sacred leadership and class distinction. 1) Prestige walling provided ritual seclusion for the sacred leader. 2) Similar prestige walling characterises the office of the principle court official and 3) roughly piled terraces supported noble households.

Excavations in the 1930's uncovered a major cemetery containing 23 graves. In these graves along with the bodies, golden bangles; golden beads; glass beads, necklaces and cowrie shell jewellery were found. Best known object found are probably the famous golden rhinoceros. These grave goods became world famous and SAHRA had declared them a National Treasure (Huffman, 2001). Mapungubwe is the earliest place in Southern Africa where grave goods were associated with status (Huffman, 2007).

Mapungubwe is also known for internal and external trade in which copper, gold, salt, ivory; glass beads, clay artefacts and textile were being traded internally between Mapungubwe and surrounding areas, and externally between Mapungubwe and places as far as China across the Indian Ocean (Huffman, 2001).

East of the study area is the stone-wall site of Thulamela, located in the north-eastern part of South Africa near Pafuri in the Kruger National Park (Vogel, 1999), near "Crooks Corner" where South Africa, Zimbabwe and Mozambique meet. The site, overlooking the Levhuvhu River covers about nine hectares.

Thulamela is a Venda word meaning "the place of giving birth". Carbon dating confirms that the kingdom existed between about 1240 AD to 1700 AD (Steyn & Miller, 1998). The excavations at Thulamela revealed two distinct phases of occupation: an earlier phase, which pre-dates the main construction of the extensive dry walling, and a distinct second phase during which the walled settlement was inhabited. Huffman connects the pre walling phase with the Mutamba group and the later phase to the Khami group.

The stone walled enclosures cluster according to size and position, these enclosures are grouped around a

central focal point, and are situated at the highest and most isolated part of the site. Non -walled areas of habitation surround the walled area. This, like in Zimbabwe, suggests that the royal leaders are not protected by walls, but by their subjects (Steyn & Miller, 1998). It has been debated that either the death of a ruler, an environmental disaster or a war over the control of land and resources was to blame for the fall of Thulamela.

2.4. Rock Art

Rock art can be found in at least 20 000 to 30 000 places in Southern Africa. This is a remarkable record of religious life and culture. Most of it was created by the San hunter-gatherers but the Khoekhoe, Iron Agefarmers and European settlers also contributed to this tradition. Hunter-gatherer art was mostly painted with small brushes or pens made of reed and shows fine lines and delicate detail. Many ingredients were used in the manufacture of the paint: charcoal was for black; red and yellow ochre for r ed and yellow; and ostrich eggshell and raptor faces for white. Other elements were also added to increase the potency or spiritual power of the art that was painted, such as the blood or venom of animals that the San regarded as possessing potency or spiritual powers (Bassett, 2001). The hunter-gatherers did not only make paint to last millenniums, but they were also very gifted artists and contributed to the rock engravings in the Karoo as well (Giliomee & Mbenga, 2007).

Most paintings are evidence of metaphors, conventions and practice of San belief. Research shows us that large antelopes, such as the eland, play a central role San cosmology; they believe that the eland can give them access to supernatural powers to heal, make rain and control game. San rock art sites provided a means to communicate and enter the spirit world. These sites were the scene of many rituals in order to communicate the spirit world. The practice of rubbing rock art was also used as a means to gain the potency of the eland and the spirit word that lay beyond the rock surface (Ouzman, 2001). The San painted elements of other groups that they came in contact with, such as the contact with herder, farmer and settler cultures as well as scenes of conflict between these cultures. Paintings of sheep and cattle, as well as Europeans with horses and guns with their hands on their hips were being seen later in San Rock art.

Painted art was not the only form of rock art that exists. Rock engravings can also be found. In the Central Limpopo Basin painted rock art and engravings often occur together. Engravings tend to contain cuples, grooves, animals, animal tracks, as well as a small range of geometric images (Smith & Ouzman, 2004). The

engravings tend to occur on boulder tumbles, glaciated pavements, hills, ridges and rocks. Sites tend to be located in semi-arid conditions within predominantly flat and rocky landscapes that may contain isolated and impressive hills and mountain ranges, vast plains and few watercourses (Ouzman, 2001). The rocks that are often chosen for engraving tend to be Ventersdorp diabase, which is a dolerite rock with a very dark outer cortex, which covers a much lighter inner rock. Newly engraved rock engravings strongly contrast in colour from un-engraved rock. The engravings darken over time due to outside exposure to the elements and sun. The practice of San rock engraving can be dated to about 14 000 years ago. These engravings don't often display the fine detail than those of the painted rock art (Ouzman, 2001).

The Khoekhoe herders of Southern Africa are descendants of hunter-gatherers groups that have acquired livestock, through trade, work, or raiding from the farmer Bantu-speakers in the northern parts of Southern Africa. Like the Bantu speaking farmers they were also a migratory people and are believed to have already been settled in the Central Limpopo Basin by the last century BCE (Eastwood & Smith, 2005). They are also contributors to the rock art tradition with their own style and variation of the practice. These locations were often near watering holes that are found right next to rock. Depictions of magical snakes are common as well as military depictions in the art of the later multi-ethnic Korana (descendants of the Khoekhoe). Very often one can find Khoekhoe rock art painted over San rock art. Fingerprints, handprints and geometric patterns of circles, dots, sunburst and aprons are often found in Khoekhoe rock art in the Central Limpopo Basin. Increasing contact with the Bantu-speaking farmers migrating southwards, they were eventually pushed to the peripheries of the area.

Forager-herder-farmer interaction occurred in the Limpopo valley can be seen in certain rock art sites in the area, where we see images such as sheep and cattle in San rock art, and many other such examples of elements of the 'other' being depicted in the rock art of the San, Khoe and Bantu.

Iron Age-farmers contributed to these paintings since about a thousand years ago in most parts of Southern Africa. Their paintings were made by both finger and brush and strongly relate to the ini tiation of young men and women.

2.5. Historical Background of Nzhelele

Nzhelele Valley, found around the Soutpansberg, is the cultural heartland of the Venda people. The landscape north of the Soutpansberg has played a pivotal cultural and ecological role in the history of South Africa. The Limpopo River, the Sand River, the Nzhelele and the Nwanetsetsi Rivers have provided water and ample food through the fertile soils surrounding them. The hills of Soutpansberg have provided shelter to a vast number of people over the generations. The Nzhelele originates high in the Soutpansberg and cuts through the landscape and passes through the heartland of present – day Venda at the foothills of Soutpansberg mountain range. The river further meanders through a series of sandstone hills, which are named Ha – Tshirundu Mountains and ends in the Limpopo River at the Ha–Dowe Mountain. It is a section of the Limpopo Valley that had been used and cultivated for thousands of years. It is argued that significant moments in the history of South Africa have taken place around the Nzhelele area. As the Nzhelele Valley is closely linked with the Venda people, it will, then, be useful to understand their history as well.

2.6 History of the Venda People

The Venda people display similar linguistic and cultural characteristics with the western Shona (Kalanga) of Zimbabwe. According to studies, the Venda nation is Shona in origin (Indigenous and Institutional Profile: Limpopo River Basin, Working Paper 112, University of Pretoria). Some aspects of the Venda language can also be compared to that of the Sotho. However, the Venda language has enough unique elements that allows it to have a status to be considered a distinct language. The language of the Venda people has three regional dialects: 1). a dialect found in the north – western Soutpansberg known as Twamamba; 2). Another one spoken in the western and central mountains called Ilafuri; 3) then Tshimbedzi which is used by Venda people in southern Zimbabwe (IWMI 2006).

There are two schools of thought that have dominated interpretations of the origins of the Venda People. One is that the Venda people migrated from somewhere in the north of the Zambezi River in the vicinity of present day Malawi. The basis of this hypothesis is from the Singo oral traditions. Singo is the totemic name of the politically dominant group among the Venda. It is alleged that during their migrati on southward through Shonaland, several Shona elements were incorporated into this pre – Venda culture. As they moved through present – day Zimbabwe and Shona territory they came into contact with some important Zimbabwean groups, like the Rozvi at Danangombe, the capital of Changamire Rozwi from 1693 to the early 1820's. The Rozvi are taken as the principal Zimbabwean dynasty of the past (IWMI 2006). It is argued that

the first three generations of the Singo lineage ruled north of the Limpopo River and the last five ruled in the Soutpansberg before the rule of the Venda Chief Makhado in 1864. This group of Shona immigrants (the royal Singo) moved into South Africa and settled on the banks of the Nzhelele River near the Soutpansberg. They established their capital known as Dzata and extended their power base which allowed them to dominate the whole Venda Kingdom. The Singo empire collapsed due to the dispute over the succession of chief Thoho- ya – Ndou. The Singo empire in the Nzhelele Valley is likely to have dispersed between 1750 and 1800 (IWMI 2006).

The second account of Venda origins surrounds the Bavenda people, who are a conglomeration of the original Venda group and several other groups. The Venda family formed the royal group and their leaders were acknowledged as chiefs of the whole population. The chieftainship of Thoho—ya-Ndou presided over an extended period of relative peace in the area. After his death, leadership was contested and three main sections developed out of this contestation. The three distinct groups are the Western, Eastern and the Southern Venda, which define the basis of the Venda classification. The Western section comprises the Ramabulana Singo, the Eastern section consists of the Tshivase and the Mpahaphuli dynasty, whilst the Southern section includes former slaves of the Singo who gradually became incorporated into the Sotho chiefdoms. These areas were the rule of independent chiefs who ruled the various Venda tribes. While the eastern tribes remained relatively isolated, the western tribes had greater contact with other tribal groups and white settlers. Information about the origins and development of the western tribes is more readily available than other sections. Their chiefs are said to descend from the more senior bloodline of Thoho—ya—Ndou. Chief Mphephu is recognized as the most senior of all the Venda chiefs of the western Venda group (IWMI 2006).

Today Nzhelele River is home to large rural settlements that are found in the upper Nzhelele Valley. The tropical climate of the Soutpansberg area and the daily rain and mist showers high up on the mountain feed into the run off streams that become the Nzhelele River. The river feeds the fertile valleys at the foothills of the Soutpansberg. Communities dotting these fertile valleys are predominantly Venda speaking and use the valley for agricultural activity. Water is taken from the Nzhelele to adjacent farms for irrigation purposes. Some of the rural households found here depend on the river for food as it is a rich source of fish. The river played a similar role in the lives of the Venda people over many generations.

2.6. Description of the affected environment

Table 1: Description of the affected environment of the proposed Eskom Power line.

Location	The project area is located within Vhembe District Municipality in Limpopo Province, South Africa (<i>Figure 1 and 2</i>)
Surrounding	The study area is in and around Musina/Messina, Artonvilla, Bosrand,
Townships/Industrial Zones/ Villages	Messina/Nancefiled and Beitbridge (Figure 1 & 2)
Land uses in and around the study area	The area is defined by dense vegetation, mountains and rivers and is characterised by - mining, nature reserves, commercial areas, residential and farming (<i>Figures 1, 3, 4, 5, 6, 7 and 8</i>)
Land owner(s)	Government , private property, residential and commercial sites, government Parastatal such as Eskom reserves and Prasa serves and nature reserves
Current conditions of the affected environment	In terms of the natural environment some portion of the site is located within nature reserves which mean the area is less/not disturbed, while some are highly disturbed due to mining activities in some areas and developed areas (e.g. <i>Figure 3-8</i>).
EAP	Baagi Environmental Consultancy CC
Applicant	Eskom Holdings SOC Ltd
Proposed development	Construction of 2x500kV Lines
Access	The development footprint is accessible through the following roads:N1; R508; R525; R572; local gravel roads and farm roads (<i>Figure 2</i>)
Defining natural features	Ridges or mountainous areas are found (<i>Figure 3</i>). Three majors rivers are found and they include the Limpopo River (north), the Sand River (mid and north of the development footprint) and Nzhelele River (south of the development) (<i>e.g. Figure 8</i>)
Zoning	Mining; farming/agricultural activities, private residences, commercial property, power generation activities

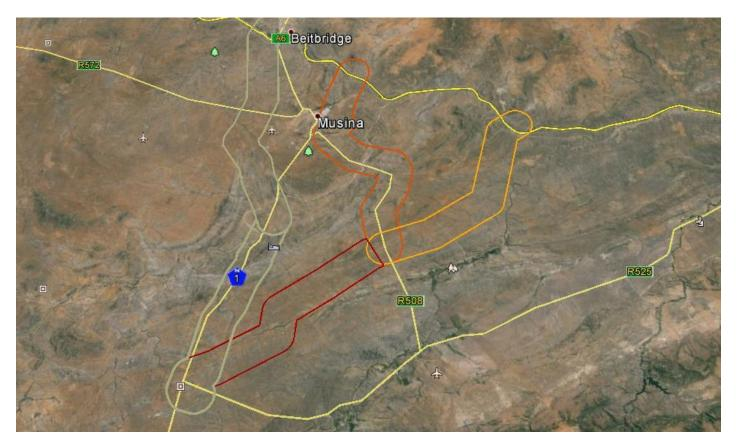


Figure 2- Location of the proposed powerline servitudes in relation to national and local roads, Beitbridge and Musina





Figure 3- The natural environment in and around the proposed development area



Figure 4- Mining areas near Musina



Figure 5- Town lands in and around Musina



Figure 6- Farms nears Musina



Figure 7- Roads in and around the development area



Figure 8- Sand River pictures



Figure 9- Railway bridge at Sand River

2.7. Description of proposed activities: Proposed Infrastructure

Table 2: List of Proposed Activities

Activity 1	Environmental Authorization Application and Water Use License Application
Activity 2	Construction of the 2x500kV power lines

2.8. Needs and Desirability

Table 3: List of activities in-line with the project scope

Activity 1	Scoping the amount of heritage resources, their value and integrity within and around the development footprint with a particular focus on resources within the proposed line servitudes. Survey and documentation and recording of cultural resources within the proposed power line area.	
Activity 2	The mapping, assessment and evaluation of the heritage value and integrity of the identified heritage resources and development of Go Area vs. No Go Area.	
Activity 3	Developing of plan of study for the Construction Environmental Management Plan report (CEMPr) Making recommendations to SAHRA and provincial heritage resources authority (LPHRA)	

3. METHODOLOGY

3.1. Legislative Requirements

Section 24 of the NEMA, No. 107 of 1998 stipulated that for any development in South African to be granted permission to go ahead an assessment of the potential impacts of the proposed development on both the natural and cultural environment needs to be conducted. As such, this HIA fulfils the requirements of NEMA and is conducted in-line with Section 38 (1) of the NHRA, No. 25 of 1999 as well as applicable 2010 EIA Regulations.

3.2. Methodology

This chapter outlines the methodologies used in conducting this scoping heritage study for the proposed Eskom power line. This is done in accordance to the Terms of Reference provided by the client for the completion of this study. Additionally, some areas of the report follow minimum standards for completion of professional

HIAs (adopted for the scoping phase) as stipulated in SAHRA minimum standard (2012) such as detailed account to the archaeological and historical background of the study area or region affected.

3.2.1 Step I: Literature Review (Desktop Phase)

 Background information search for the proposed development took place following the receipt of appointment letter. Sources used included, but not limited to published academic papers and HIA studies conducted in and around the region where the current development will take place;

3.2.2. Step II: Physical Survey

- The physical survey of the proposed Nzhelele-to Zimbabwe border transmission was undertaken on two occasions first for site orientation and second for the survey (February 2015).
- The site orientation was conducted by Nkosinathi Tomose (principal archaeologist and heritage consultant)
- The survey was conducted by Miss Khosi Mngomezulu and Miss Gugu Dube former heritage consultants for NGT Consulting;
- The objective of the survey is to locate and identify archaeological and heritage resources and/or sites within the proposed Nzhelele to the border of Zimbabwe power line route;
- To record and document identified resources using necessary and applicable tools and technology;
- The physical survey is deemed necessary since the desktop phase yielded some information about the history and heritage of the Limpopo Province and the region under consideration;
- The survey paid special attention to disturbed and exposed layers of soils as such as eroded surfaces because these areas are more likely to exposed or yield archaeological and other heritage resources that may be buried underneath the soil and brought to the earth surface by natural, animal and human activities;
- The following technological tools will be utilitized for documenting and recording located and/or identified sites:
 - Garmin GPS (i.e. Garmin 62s): to take Lat/Long coordinates of the identified sites and to track the site.
 - DELL Notebook aided with Garmin Basecamp Software, Google Earth: to plot the propose project footprint.

- o Samsung: to take photos of the affected environment and the identified sites.
- For the identified sites: open sources GIS system (Quantum) was used to map them in the landscape.
- Shapefiles provided by the client will be used to map the project area and sites located in and around the proposed line corridor.

3.2.3. Step III: Data Consolidation and Report Writing

All the archaeological and heritage data as well as the data captured on the development area by means of Google Earth spotting is used as a baseline for this desktop heritage study. This data is also use to develop assessment for current and future impacts within the development footprint:

- Assessment of the significance of the cultural resources in terms of their archaeological, built
 environment and landscape, historical, scientific, social, religious, aesthetic and tourism value;
- Description of possible impact of the proposed development on these cultural environment and remains, according to a set of standard and conventions for the management of the cultural environment;
- Proposal of suitable mitigation measures to minimize possible negative impacts on the cultural environment and resources that may result from the proposed power line;
- Review of applicable legislative requirements: <u>as discussed in section 1.1 above under Terms of Reference for the Appointment of Heritage Specialist.</u>
- Highlighting of assumptions, exclusions and key uncertainties. Chapter 4 below.
- The final step involves the consolidation of the data collected using the various sources as described above.
- Discussing the findings and making recommendation on the management and mitigation measures of the identified cultural environmental features and the potential heritage resources that might be encountered within and around these cultural environment areas such as local farmsteads.

3.2.4. Assessment of Site Significance in Terms of Heritage Resources Management Methodologies

The significance of heritage the identified heritage resources sites was based on four main criteria:

- Site integrity (i.e. primary vs. secondary context)
- Amount of deposit, range of features (e.g., stonewalling, stone tools and enclosures)
 - Density of scatter (dispersed scatter)
 - \circ Low < 10/50m²
 - o Medium 10-50/50m²
 - \circ High >50/50m²
- Uniqueness and;
- Based on the site integrity, amount of deposits and uniqueness the identified resources were assessed in terms of the potential to answer research questions.

Management actions and recommended mitigation, which will result in a reduction in the impact on the sites, will be expressed as follows:

- A No further action necessary;
- B Mapping of the site and controlled sampling required;
- C No-go or relocate pylon position;
- D Preserve site, or extensive data collection and mapping of the site; and
- E Preserve site

Impacts on these sites by the development will be evaluated as follows:

Site Significance

The following site significance classification minimum standards as prescribed by the SAHRA (2006) and approved by the ASAPA for the SADC region were used for the purpose of this report.

Table 4: Site significance classification for archaeological standards for palaeontological and meteorite sites standards as prescribed by SAHRA. Adopted to all heritage sites within the affected environment for the proposed powerline

FIELD RATING	GRADE	SIGNIFICANCE	RECOMMENDED MITIGATION
National Significance (NS)	Grade 1	-	Conservation; National Site nomination
Provincial Significance (PS)	Grade 2	-	Conservation; Provincial Site nomination
Local Significance (LS)	Grade 3A	High Significance	Conservation; Mitigation not advised
Local Significance (LS)	Grade 3B	High Significance	Mitigation (Part of site should be retained)
Generally Protected A (GP.A)	-	High / Medium Significance	Mitigation before destruction
Generally Protected B (GP.B)	-	Medium Significance	Recording before destruction
Generally Protected C (GP.A)	-	Low Significance	Destruction

3.2.5. Impact Assessment Criteria in Accordance to Plomp 2004

An impact can be defined as any change in the physical-chemical, biological, cultural and/or socio-economic environmental system that can be attributed to human activities related to alternatives under study for meeting a project need.

The significance of the aspects/impacts of the process will be rated by using a matrix derived from Plomp (2004) and adapted to some extent to fit this process. These matrixes use the consequence and the likelihood of the different aspects and associated impacts to determine the significance of the impacts.

The significance of the impacts will be determined through a synthesis of the criteria below:

Table 5- Probability of Impacts (This describes the likelihood of the impact actually occurring)

Improbable:	The possibility of the impact occurring is very low, due to the circumstances, design or experience.
Probable:	There is a probability that the impact will occur to the extent that provision must be made therefore.
Highly Probable:	It is most likely that the impact will occur at some stage of the development.
Definite:	The impact will take place regardless of any prevention plans and there can only be relied on mitigatory measures or contingency plans to contain the effect.

Table 6- Duration of Impact Occurring (The lifetime of the impact)

Short Term:	The impact will either disappear with mitigation or will be mitigated through natural processes in a time span shorter than any of the phases.				
Medium Term:	The impact will last up to the end of the phases, where after it will be negated.				
Long Term:	The impact will last for the entire operational phase of the project but will be mitigated by direct human action or by natural processes thereafter.				
Permanent:	The impact is non-transitory. Mitigation either by man or natural processes will not occur in such a way or in such a time span that the impact can be considered transient.				

Table 7- Scale of Impact (The physical and spatial size of the impact)

Local:	The impacted area extends only as far as the activity, e.g. footprint
Site:	The impact could affect the whole, or a measurable portion of the above mentioned properties.
Regional:	The impact could affect the area including the neighbouring residential areas.

Table 8- Magnitude/ Severity of Impacts (Does the impact destroys the environment, or alters its function)

Low:	The impact alters the affected environment in such a way that natural processes are not affected.
Medium:	The affected environment is altered, but functions and processes continue in a modified way.
High:	Function or process of the affected environment is disturbed to the extent where it temporarily or permanently ceases.

Table 9- Significance of Impact (This is an indication of the importance of the impact in terms of both physical extent and time scale, and therefore indicates the level of mitigation required)

Negligible:	The impact is non-existent or unsubstantial and is of no or little importance to any stakeholder and can be ignored.
Low:	The impact is limited in extent, has low to medium intensity; whatever its probability of occurrence is, the impact will not have a material effect on the decision and is likely to require management intervention with increased costs.
Moderate:	The impact is of importance to one or more stakeholders, and its intensity will be medium or high; therefore, the impact may materially affect the decision, and management intervention will be required.
High:	The impact could render development options controversial or the project unacceptable if it cannot be reduced to acceptable levels; and/or the cost of management intervention will be a significant factor in mitigation.

Table 10 -The following weights were assigned to each attribute

Aspect	Description	Weight
Probability	Improbable	1
	Probable	2
	Highly Probable	4
	Definite	5
Duration	Short term	1
	Medium term	3
	Long term	4
	Permanent	5
Scale	Local	1
	Site	2
	Regional	3
Magnitude/Severity	Low	2
	Medium	6
	High	8

This study is conducted on behalf of Baagi Environmental Consultancy/ Eskom Holdings SOC Ltd

Significance	Sum (Duration, Scale, Magnitude) x Probability						
	Negligible	≤20					
	Low	>20 ≤40					
	Moderate	>40 ≤60					
	High	>60					

The significance of each activity should be rated without mitigation measures (WOM) and with mitigation (WM) measures for both construction, operational and closure phases of the proposed development.

Table 11- Heritage Impact Assessment

Nature of Impact	Management Measures	Duration	Scale	Magnitude /Severity	Probability	Rating No. Ac.Tab10	Significance rate
Loss of a cultural resource (e.g. an archaeological sites,	Without management	1	1	2	1	80	Negligible
historic buildings, burial ground and grave, secrete forest, rock art site, initiation site)	With management	1	1	2	1	24	Negligible
Degradation of a cultural	Without management	5	2	8	4	39	Low
	With management	4	2	6	2	24	Low
Plunder of material from cultural sites	Without management	1	1	2	1	4	Negligible
	With management	1	1	2	1	4	Negligible
Visual impairment of heritage sites from powerline	Without management	1	1	2	1		Negligible
	With management	1	1	2	1		Negligible

4. ASSUMPTIONS: LIMITATIONS, EXCLUSIONS AND UNCERTAINITIES

The following exclusions or limitations have direct consequence to the study and its results:

4.1. Limitations:

The project footprint covers several farms and properties. The width of the proposed corridors
cover an area of approximately 4km each - as not detailed or systematic surveys were conducted
for individual corridors as this would takes years to complete. To mitigate against this limitation,

SAHRA projects database was consulted to close gaps in areas that could not be visited in the current survey (e.g. Figure 10- example of SAHRA database atlas on completed projects in and around the study area).

- The survey was conducted in February 2014; as such there was high level of vegetation cover for the archaeologist/heritage surveyors to pick up all the different archaeological and heritage features in the landscape such as unmarked graves and Stone Age artefacts like stone tools. This forms one major limitation in terms of observing and recording all forms of archaeological and heritage sites in the surveyed landscape.
- In some case where there is evidence of ruins there was high level of vegetation cover which limited clear observation of the environment around these ruins.
- In other cases there was evidence of graves in the landscape, but these could not be clearly verified as they lacked markers to ascertain with certainty that they are indeed burial grounds and graves.

4.2. Exclusions:

No formal heritage social consultation took place within the scope of this study to enquire with the
local chiefs and residents about the known heritage resources in and around the development
footprint. As such some of the area's intangible heritage and stories maybe bemissing.

4.3. Uncertainties

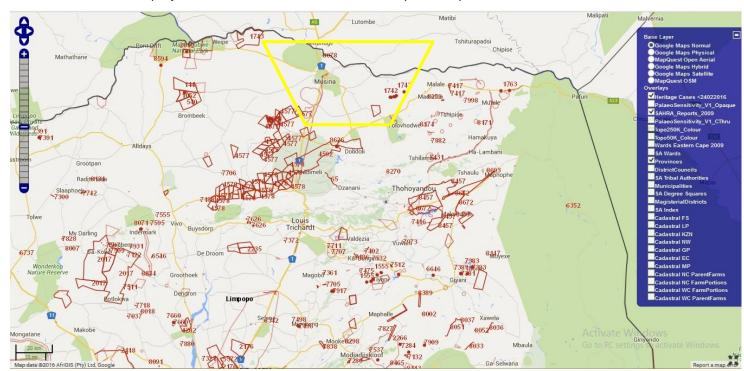
Heritage studies like most other specialist studies often experience many challenges during and after the physical survey of the proposed development area. From an archaeological and general heritage perspective - the assumption is often made that the amount of identified archaeological and heritage resources during a physical survey of the proposed development area represents the sum of the total amount of resources that exist in and around the development area. This is often not true because the nature of some the archaeological and heritage resources being subterranean in nature and as such, one cannot totally rule out their presence or existence within the project area. These resources may be exposed or brought to the surface during the construction phase of the project which will involve excavation for foundations of the homes. This presents one of the major uncertainties regarding the 'holistic' management of archaeological and heritage resources within the project footprint. Archaeologists and heritage specialists refer to the discovery of such resources as chance finds and to mitigate such uncertainty - it is always advised that should such chance finds be made of

archaeological and heritage resources the ECO should report them to the nearest SAHRA office or museum or call an archaeologist and/or heritage specialist to investigate the finds and make necessary recommendations.

5. FINDINGS

5.1. Research on SAHRA HIA's conducted in and around the proposed development area:

- An HIA conducted for the proposed development of Musina Western Ring Road by Dr J van Schalkwyk did not identify any heritage resources (November 2010)
- An HIA conducted for the proposed township establishment on Portion 5 of the Farm Uitenpas 2-MT, near Musina by Vhufa- Hashu Heritage Consultants CC did not identify any heritage resources (September 2008)
- A Heritage Scoping study conducted for the proposed Borutho-Nzhelele 400kV Transmission Line ower lines by N, G. Tomose & Dr M. Murimbika led to the identification of the following heritage resources (April 2012):
 - o Archaeological sites, rock art and burial grounds and graves site.
- Although there have been many other studies conducted in and around the study not all the studies have contributed to the identification of heritage resources. Figure 10 below is an illustration of projects conducted in and around the study area as per SAHRA database.



This study is conducted on behalf of Baagi Environmental Consultancy/ Eskom Holdings SOC Ltd

Figure 10- Map of SAHRA database consulted for projects conducted in and around the study area @ SAHRA, 2016. Yellow trapezoid our area of concern.

5.2. Field Findings

The survey of the proposed line servitudes yielded approximately 3 heritage sites. The sites consist of an Iron Age archaeological site complex (*Table 12-13 and Figures 9-10*), a burial grounds and grave site in form of an active cemetery (*Table 14-15* and *Figure 11*), and built environment and landscape features in form of old Artonvilla Mining Village (*Table -16-17* and *Figure 12*).

Table 12- Site ZZ-01 Description and Field Grading

Site Name:	ZZ-01
Туре:	Archaeological
Density:	Medium
Location/GPS Coordinates:	22°25'3.76"S 30°14'11.69"E
Approximate Age:	Older than 80 years
Applicable NHRA Section:	Section 35
Site significance classification in accordance to	Table 4 as prescribed by SAHRA
Field Rating	GPA
Grade	Grade 3c
Heritage Significance	High
Description:	
	cal site complex located with Meremani Nature Reserve. archaeological research in Meremani Nature Reserve

Table 13- Impact assessment rating to site ZZ-01 in accordance to Plomp 2004 impact assessment ratings (Refer to Section 3.2.5)

Nature of Impact	Management Measures	Duration	Scale	Magnitude /Severity	Probability	Rating Value. Ac.Tab10	Significance rate
Loss of a cultural resource	Without management	5	3	8	5	80	High

(e.g. an archaeological sites, historic buildings, burial ground and grave, secrete forest, rock art site, initiation site)	With management	4	2	6	2	24	Low
Degradation of a cultural	Without management	5	2	8	4	39	Low
	With management	4	2	6	2	24	Low
Plunder of material from cultural sites	Without management	1	1	2	1	4	Negligible
- Cartar ar artas	With management	1	1	2	1	4	Negligible
Visual impairment of heritage sites from powerline	Without management	4	2	6	4	48	Moderate
	With management	4	2	2	2	10	Negligible



Figure 11- Meremani Nature Reserve archaeological dig



Figure 12- Arial view of the sites within Meremani Nature Reserve

Table 14- Site ZZ-02 Description and Field Grading

Site Name:	ZZ-02			
Type:	Burial Grounds and Graves			
Density:	High Density			
Location/GPS Coordinates:	22°19'28.53"S 30° 2'47.21"E			
Approximate Age:	Less than 60 years			
Applicable NHRA Section:	Section 36			
Site significance classification in accordance to Table 4 as prescribed by SAHRA				
Field Rating	GPA			
Grade	Grade 3c			

Heritage Significance	High			
Description:				
This is a recent cemetery with approximately with over 2000 graves in 2015 (probable over 3000 graves				

This is a recent cemetery with approximately with over 2000 graves in 2015 (probable over 3000 graves in 2016). Some of the graves have granite headstones and dressing. Other graves have stone mound and soil mound dressing and headstones. The cemetery is active – meaning that it is in use (*Figure 11*).

Table 15-Impact assessment rating to site ZZ-02 in accordance to Plomp 2004 impact assessment ratings (Refer to Section 3.2.5)

Nature of Impact	Management Measures	Duration	Scale	Magnitude /Severity	Probability	Rating Value. Ac.Tab10	Significance rate
Loss of a cultural resource (e.g. an archaeological sites, historic buildings, burial ground and grave, secrete forest, rock art site, initiation site)	Without management	5	3	8	5	80	High
	With management	4	2	6	2	24	Low
Degradation of a cultural	Without management	5	3	8	5	80	High
	With management	4	2	6	2	24	Low
Plunder of material from cultural sites	Without management	1	1	2	1	4	Negligible
	With management	1	1	2	1	4	Negligible
Visual impairment of heritage sites from powerline	Without management	5	1	2	2	16	Negligible
	With management	5	1	2	2	16	Negligible



Figure 13-Musina Cemetery

Table 16- Site ZZ-03 Description and Field Grading

Site Name:	ZZ-03
Туре:	Built Environment & Landscape
Density:	Medium
Location/GPS Coordinates:	22°18' 23.67"S 30° 5' 0.27"E
Approximate Age:	Older than 80 years
Applicable NHRA Section:	Section 34
Site significance classification in acco	ordance to Table 4 as prescribed by SAHRA
Field Rating	GPC
Grade	Grade 3E
Heritage Significance	High
Description:	

This is a r built environment complex of over 78 structure in total (*Figure 12-13*). Some of the unique structures are the amphitheatres associated with South African historic mining hostels meant for the entertainment of hostel dweller (*Figure 13 – the yellow and red circles*).

Table 17-Impact assessment rating to site ZZ-03 in accordance to Plomp 2004 impact assessment ratings (Refer to Section 3.2.5)

Nature of Impact	Management Measures	Duration	Scale	Magnitude /Severity	Probability	Rating Value. Ac.Tab10	Significance rate
Loss of a cultural resource (e.g. an archaeological sites, historic buildings, burial ground and grave, secrete forest, rock art site, initiation site)	Without management	5	1	6	5	60	Moderate
	With management	4	1	6	2	22	Low
Degradation of a cultural	Without management	5	3	8	5	80	High
	With management	4	2	6	2	24	Low
Plunder of material from cultural sites	Without management	1	1	2	1	4	Negligible
	With management	1	1	2	1	4	Negligible
Visual impairment of heritage sites from powerline	Without management	5	1	2	2	16	Negligible
	With management	5	1	2	2	16	Negligible





Figure 14-Artonville Mining Village



Figure 15: Artonvilla mining community. Note the amphitheatre in red circle and old compound design in yellow circle.

6. DISCUSSION OF THE RESULTS

From the background information search of the broader Limpopo region, the Limpopo Province is a known to contain some of South Africa's most researched archaeological, rock art, historical and other cultural heritage sites. West of the project area, along the Limpopo River, sites of Mapungubwe and Great Zimbabwe cultures are found (*Figure 16*). Some of these sites extend to the project foot print on the western end such as Khami sites (*Figure 16*). On the eastern end of the project footprint Late Iron Age sites have been found in Meremani Nature Reserve (*e.g. Figure 11*). It can, therefore, be argued that the project area is located with a rich cultural landscape with a high potential of producing more archaeological, rock art and other heritage resources sites if extensively and systematical surveyed. The current survey resulted to three sites complexes within Alternative 2B and Alternative 2B (*Figure 18*). The site ZZ-01 is found within Alternative 2B and the site complex ZZ-02 and ZZ-03 are found within Alternative 2A.

The sizes of the proposed alignments or corridors which cover approximately 4km wide each did not allow for this – this process could take years to complete. To mitigate against such a challenge, heritage database from SAHRA was consulted and supplemented with Google Earth spotting of the affected areas/environment and used this together with existing database to analyse which of the corridors should be approved in terms of heritage resources management (*Figure 10*). Furthermore, an interview with one of the renowned Iron Age experts/archaeologists doing research in the Limpopo region was held between Miss Khosi Mngomezulu (NGT Staff member) and Professor Tom Huffman of the University of the Witwatersrand in 2014 to discuss the project. According to Prof Huffman (during the interview) and the assessment of the proposed route and its alternatives, all routes have the potential to produce more Iron Age sites if extensively and systematically surveyed. This process could, however, take years to complete and pose a limitation for the current study.

In terms of alternatives with high potential of producing archaeological and heritage resources:

- Alternative 1 was identified as having a High Potential of producing Iron Age sites as compared to other alternatives.
- Alternative 2B is the second alternative with a High Potential of producing Iron Age sites and rock art is known to occur within Meremani Nature Conservation.
- This assertion is supported by existing archaeological maps database of the affected environment (e.g. Figure 16, 17 & 18). From Figure 16 we can see that Alternative 1A has more potential archaeological yield areas as compared to Alternative 2B (small red ink).

- The southern section of Alternative 1 is less likely to produce any archaeological sites studies
 conducted in this area in the past did not result to identification of heritage sites or resources in
 this area.
- Alternative 2 and a combination of Alternative 1 and Alternative 2, herewith referred to as Alternative 1/2, also have less probability of producing archaeological and heritage resources.
- Although two site complexes were identified in Alternative 2A this Alternative has less probability
 of yielding vast amounts of archaeological and heritage resources as compared to Alternative 1 and
 Alternative 2.

Based on the available database of known archaeological and heritage resources and assessment of areas with a high probability of producing archaeological resources, it is argued that the central and northern section of Alternative 1 is of High Risk. Alternative 2B is also of High Risk as compared to Alternative 2A. Alternative 2 and Alternative 1/2 are having Less Risk.

The developer should therefore consider a combination of Alternative 1/2, Alternative 2 and Alternative 2A for the proposed development as the preferred alternatives. Alternative 1 is the second preferred Alternative to Alternative 1/2 and Alternative 2. Furthermore, there is already existing powerlines in the northern section of Alternative 1. Alternative 2B is a No-Go-Area, there are known archaeological sites and there is an active research programme in the alternative. Furthermore, Alternative 2B is located within a conservation area which creates another Fatal Flaw in terms of biodiversity.

In Alternative 2A two heritage resources were identified, however, these heritage resources can easily be mitigated by means of avoidance during the construction phase of the project (*Figure 19*). Furthermore, Artonvilla site is a dilapidated mining compound (*Figure 14 and 15*) and the Musina cemetery can easily be avoided (*Figure 13*). Based on the above, the following conclusions and recommendations are made about the project.

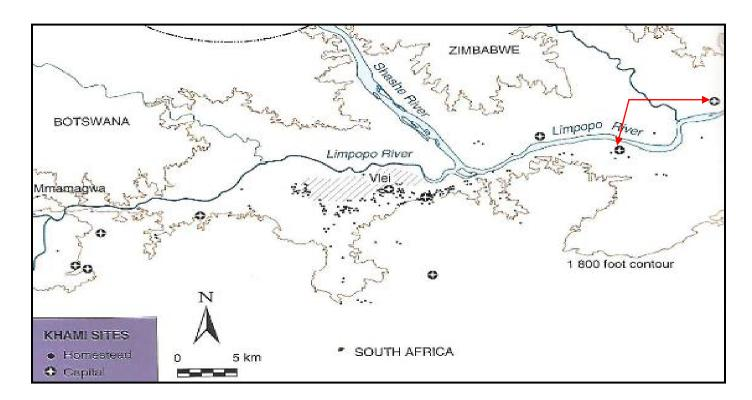


Figure 16- Distribution of Khami (Late Iron Age) sites along the Limpopo River. Note to Khami Capital near our project area (red arrow). @ Huffman, 2007.

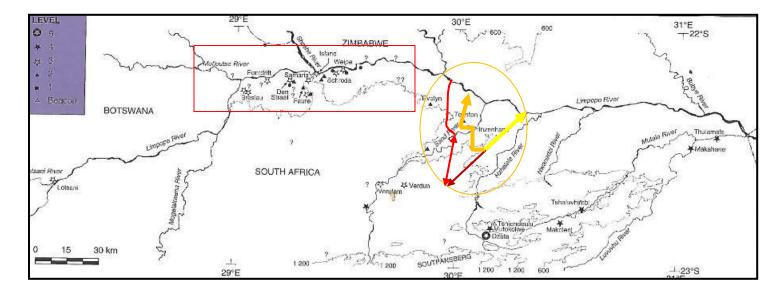


Figure 17- Distribution of known archaeological sites west of the project footprint. @ Huffman, 2007.

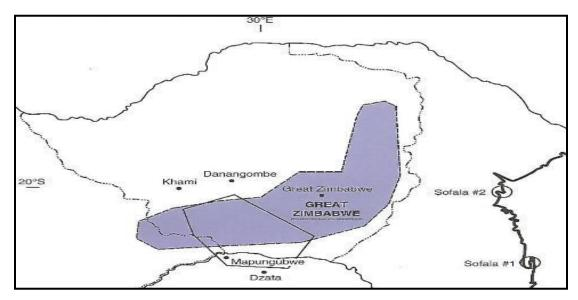


Figure 18- The extent of Mapungubwe culture in the diagonal box. @ Huffman, 2007.

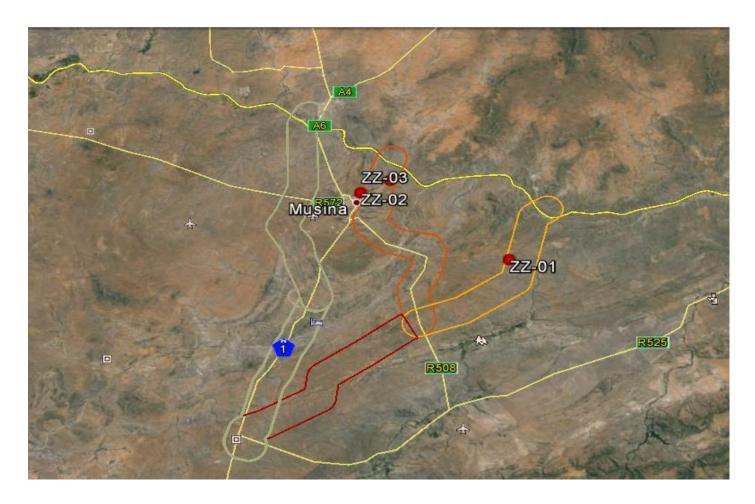


Figure 19- Distribution of the three identified heritage site complexes within Alternative 2A and Alternative 2B

7. CONCLUSIONS

The following conclusions are made about the proposed development area:

- It is concluded that the heritage scoping of the affected environment yielded the archaeological, history and heritage of the affected environment and we know from this that the development footprint is located within a rich cultural landscape.
- The proposed development has a potential to contribute to the discovery of new archaeological and heritage sites in the region, but also the potential to contribute to the destruction of archaeological resources.
- Based on the various analyses of the project area and the proposed powerline corridors it is concluded that Alternative 2B be omitted from the list of preferred alternatives. Alternative 1 is has a potential to impact on more archaeological resources because it is closer to the Mapungubwe cultural landscape especially in the northern section. However, there is an existence of powerlines in the in this corridor. If the new line will be set/established east of existing powerline this alternative can be considered as least preferred Alternative to Alternative 2 and Alternative 2A and Alternative 1/2.
- Alternative 2, Alternative 2A and Alternative 1/ 2 the most preferred alternatives for the proposed powerlines these are the alternatives that should be granted a Positive Review Comment. However, should these two alternatives not be considered by the developer; Alternatives 1 should be considered.

8. RECOMMENDATIONS

The following recommendations are made about the proposed development:

- It is recommended that SAHRA approves Alternative 2, Alternative 2A and Alternative 1/2 the most preferred alternatives for the proposed powerlines and grant this alternative a **Positive Review**Comment
- Should these alternatives not work out Alternative 1 and Alternative 1B not be supported by the developer, SAHRA should consider Alternative 1 with the powerline developed east of the existing powerlines found along the alternative in the northern section.
- It is recommended to the client that once the EIA process has been completed, a specialist walkdown programme should be developed for the approved Alternative (i.e. preferable Alternative 2, Alternative 2A and Alternative 1/2) as part of the Construction Environmental Management

Programme.

- A heritage consultant or archaeologist should be employed in the specialist walkdown to conduct a
 site specific HIA for the preferred alternative and assess the location of tower positions in relation to
 any other heritage resources that would be identified in the walkdown as part of Construction
 Environmental Management Programme.
- The heritage specialist would then advise both SAHRA and the developer on the mitigation measures
 for sites that would be impacted and applied for heritage permits for their mitigation in line with the
 NHRA, No. 25 of 1999.
- Furthermore, a palaeontological study should be conducted as part of the site specific HIA since areas of the affected environment show sign of rocks with high and medium sensitivity levels in terms of palaeontological resources (*Figure 18*). This HIA did not cover the scope of the Palaeontological Impact Assessment (PIA)

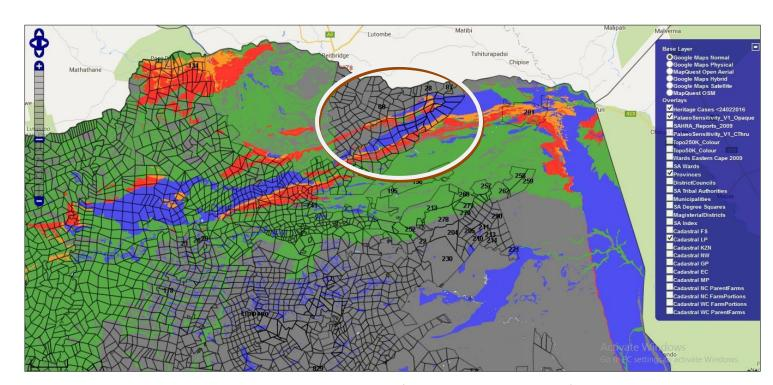


Figure 20 -SAHRA Palaeontological Sensitivity Map show areas of high to medium sensitivity for palaeontological resources @ SAHRA, 2016.

9. REFERENCES

Bradfield, J., Holt, S. & Sadr, K., 2009. The Last of the LSA on the Makgabeng Plateau, Limpopo Province. *South African Archaeolical Bulletin*, 190(64), pp. 176-183.

Chazen, M. et al., 2008. Radiometric Dating of the Earlier Stone Age Sequence in Excavation I at Wonderwerk Cave, South Africa: Preliminary Results. *Journal of Human Evolution*, 55(1), pp. 1-11.

Giliomee, H. & Mbengu, B., 2007. Nuwe Geskiedenis van Suid-Afrika. Kaapstad: Tafelberg.

Hall, S. & Smith, B., 2000. Empowering places: Rock Shelters and Ritual Control in Farmer-Forager Interactions in the Norhtern Province. *Goodwin Series*, 8(African Naissance: THe Limpop Valley 1000 Years Ago), pp. 30-46.

History, S., n.d. Kingdoms of Southern Africa: Thulamela. [Online]

Available at: http://www.sahistory.org.za/kingdoms-southern-africa-thulamela [Accessed 10 12 2014].

Huffman, T. N., 2005. *Mapungubwe: Ancient African Civilisation on the Limpopo.* Johannesburg: Witwatersrand University Press.

Huffman, T. N., 2007. *Handbook to the Iron Age: The Archaeology of Pre-Colonial Farming Societies in Southern Africa*. Pietermaritzburg: University of KwaZulu-Natal Press.

Institute International Water Management, 2006. *Indigenous and Institutional Profile: Limpopo River Basin, Working Paper 112.* [Online]

Available at: http://www.iwmi.cgiar.org/Publications/Working_Papers/working/WOR112.pdf [Accessed 10 12 2014].

Kuman, K., 2014. Acheulean Industrial Complex. Encyclopedia of Global Archaeology, pp. 7-18.

Kuman, K., 2014. Olduwan Industrial Complex. Encyclopedia of Global Archaeology, pp. 5560-5570.

Kuman, K. & Clarke, R. J., 2000. Statigraphy, Artefact Industries and Hominid Associations for Sterkfontein, Memeber 5. *Journal of Human Evolution, 38 (6):*, pp. 827-847.

Kuman, K. & Field, A. S., 2009. The Oldowan Industry from Sterkfontein caves, South Africa. In: *The Cutting Edge: New Approaches to the Archaeology of Human Origins*. s.l.:s.n., pp. 151-169.

Kuman, K., Field, A. S. & Thackery, J. F., 1997. Discovery of New Artefacts at Kromdraai. *South African Journal of Science*, 93(4), pp. 187-193.

Kuman, K., Le Baron, J. C. & Gibbon, R. J., 2005. Earlier Stone Age Archaeology of the Vhembe-Dongola National Park (South Africa) and vicinity. *Quaternary International*, Volume 129, pp. 23-31.

Lepre, C. J. & Kent, D. V., 2010. New Magnetostratigraphy for the Olduvai Subchron in the Koobi Fora Formation, Northwest Kenya, with Implications of Early Homo. *Earth and Planetary Science Letters 290(3)*, pp. 362-374.

Lombard, M., 2006. Direct Evidence for the Use of Ochre in the Hafting Technology of Middle Stone Age tools from Sibudu Cave, Kwazulu Natal. *Souhtern African Humanities* 18:, pp. 57-67.

McBrearty, S. & Brooks, A. S., 2000. The Revolution that wasn't: A New Interpretiation of the Origin of Modern Human Behaviour. *Journal of Human Evolution 39 (5):*, pp. 453-563.

Pickering, T. R. et al., 2012. New Hominid Fossils from Member 1 of the Swartkrans Formation, South Africa.. *Journal of Human Evolution, 62:*, pp. 618-628.

Pollarolo, L. & Kuman, K., 2009. Excavation at Kudu Koppie site, Limpopo Province, South Africa. *South African Archaeological Bulletin*, 189(69-74), p. 64.

Rifkin, R. F., 2005. *Progress Report on Excavation carried out at Weipe 508, Limpopo Province,* s.l.: Phase II Report for Archaeology Honours.

Schoeman, M. H., 2009. Excavating the 'Waterpits in the Mountain': The Archaeology of the Shashe-Limpopo Confluence Area Rain Hill Rock Tanks. *Southern African Humanities*, Volume 21, pp. 275-298.

Steyn, M., Miller, S., Nienaber, W. C. & Loots, M., 1998. Late Iron Age Gold Burials from Thulamela (Pafuri Region, Kruger National Park). *South African Archaeological Bulletin*, 53(168), pp. 73-85.

Sutton, M., 2012. *The Archaeology of Swartkrans cave, Gauteng, South Africa: New Excavations of Members 1 and 4..* Unpublished PhD Dissertation: University of Witwatersrand.

Sutton, M. B., 2003. A Survey of Middle Stone Age Sites on Parma Farm, Limpopo River Basin. *Unpublished MSc Thesis, University of Witwatersrand, Johannesburg, South Africa*.

Van Doornum, B., 2014. Balerno Shelter 3: A Later Stone Age Site in the Shashe-Limpopo. *South African Humanities*, Volume 26, pp. 129-155.

Van Doornum, B. L., 2007. Tshisiku Shelter and the Shashe-Limpopo Confluence Area Hunter-Gatherer Sequence. *South African Humanities*, Volume 19, pp. 17-67.

Van Doornum, B. L., 2008. Sheltered from Change: Hunter-Gatherer Occupation of Balerno Main Shelter, Shashe-Limpopo Confluence Area, South Africa. *South African Humanities*, Volume 20, pp. 249-284.

Vardy, N., 2014. Iron Age Sites in Limpopo: Thulamela. [Online]

Available at: http://www.archaeologysa.co.za

[Accessed 7 10 2014].

Vhavenda, 2001. Luonde. [Online]

Available at: http://luonde.co.za/pdfs/Brief-History-updated-jan-2011.pdf

Wadley, L., 1993. The Pleistocene Later Stone Age South of the Limpopo River. *Journal of World Prehistory,* 7(3):, pp. 243-296.

Wadley, L., 2005. Putting Ochre to the test: Replication studies of Adhesives that may have been used for hafting tools in the Middle Stone Age. *Journal of Human Evolution 49:*, pp. 587-601.

Wood, M., 2000. Making Connections: Relationships between International Trade and Glass Beads from the Shashe-Limpopo Area. *Goodwin Series*, *8*, *African Naissance: The Limpopo Valley* 1000 Years Ago, pp. 78-90.